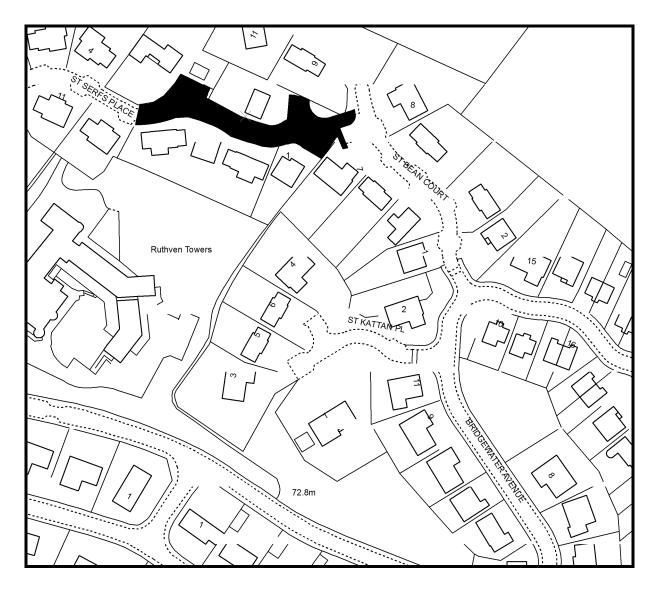
# **Schedule for Additions to the List of Public Roads**

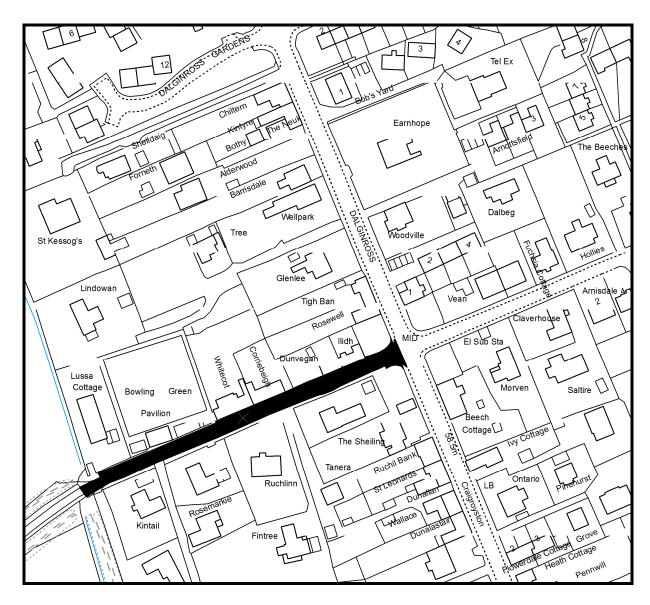
						Street		Financial Implications	
Town	Street Name	Construction Consent No.	Developer	Length	Ward	Lighting Columns	Remarks	Roads	Street Lighting
Alyth	Isla Road	CC/PK/06/20	Cullochgold Services	30m	2	0		£674	£0
Auchterarder	St Serf's Place	CC/PK/08/08	DCT Civil Engineering	100m	7	5	Works completed by PKC having called in the bond	£2245	£325
Comrie	Camp Road	N/A	Perth and Kinross Council	173m	6	0	Part of the 2013 Flood Protection Works	£3884	£0
Dunning	Access Road leading to Rossie Steading	CC/PK/07/24	Countryside Steading Conversions	416m	7	0		£9339	£0
Greenloaning	Sheriffmuir Close	CC/PK/08/11	WHP Developments	115m	7	6		£2582	£390
Kinnesswood	Whitecraigs	CC/PKC/10/11	A & J Stephen	90m	8	3		£2021	£195
Perth	Bridge Lane	N/A	Perth and Kinross Council	N/A	12	0	Mill St Public Realm Improvements (Widening of footway 8m)	£30	£0
Perth	Burts Close	N/A	Perth and Kinross Council	80m	12	0	Mill St Public Realm Improvements	£299	£0
Perth	Mill Street including East and West Car Parks	N/A	Perth and Kinross Council	N/A	12	0	Mill St Public Realm Improvements (Widening of footway 130m)	£486	£0
TOTALS				1004m		14		£21,560	£910



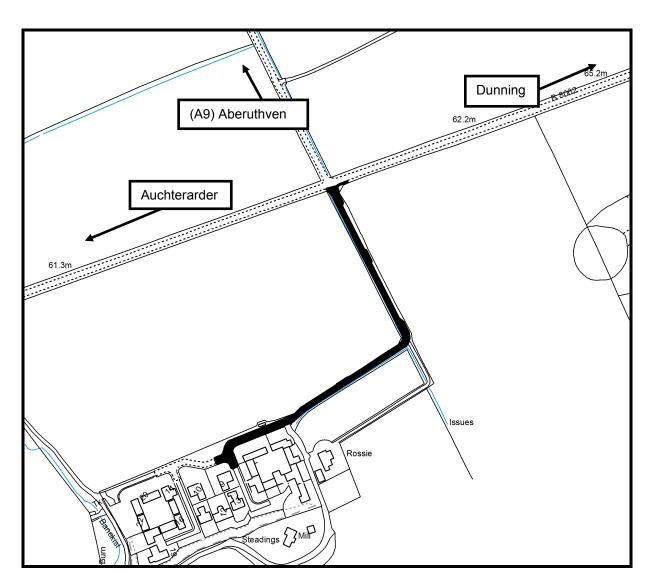
## St Serf's Place Auchterarder



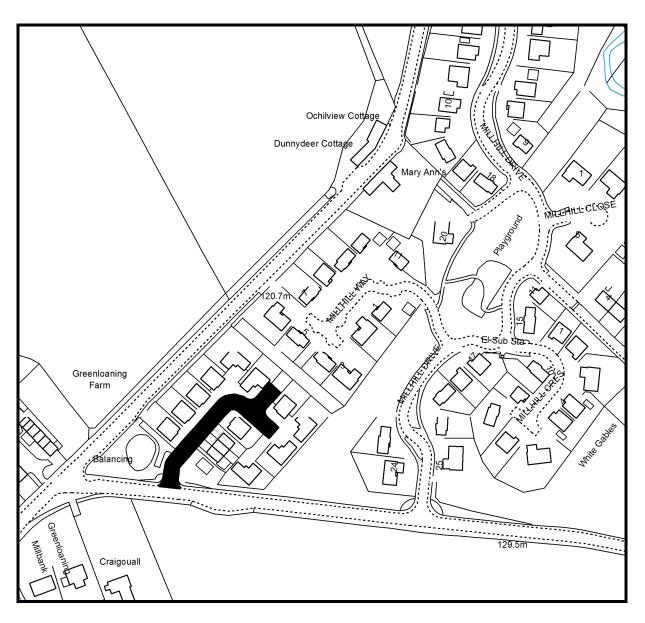
#### Camp Road, Comrie



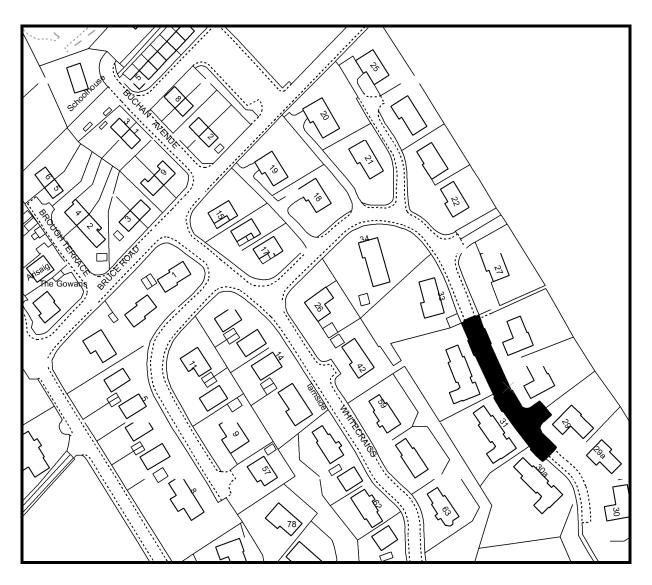
# Access Road leading to Rossie Steading, Dunning



## Sheriffmuir Close, Greenloaning



### Whitecraigs, Kinnesswood

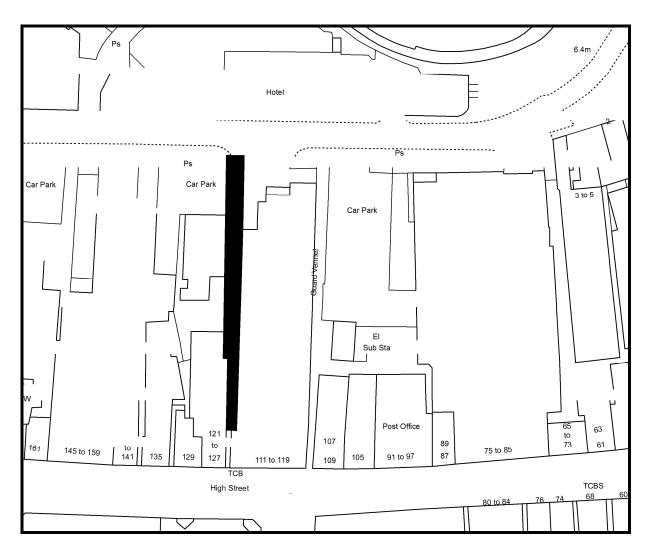


© Crown copyright [and database rights] 2017. OS 100016971. Use of this data is subject to terms and conditions.

# Bridge Lane, Perth



## Burts Close, Perth



### Mill Street, Perth

