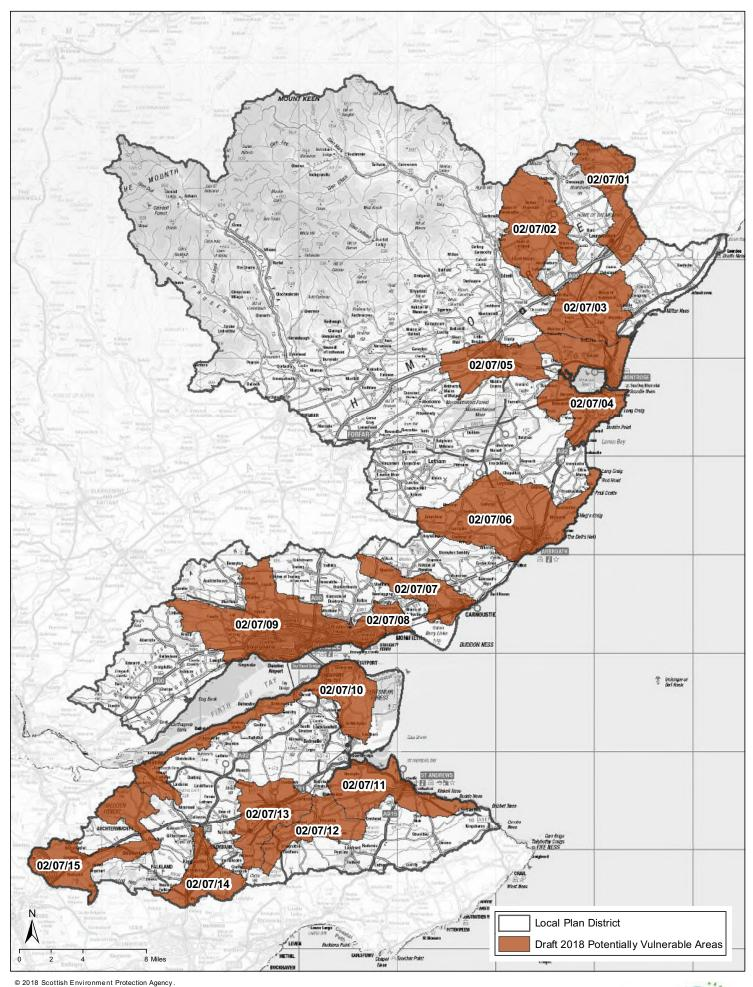


© 2018 Scottish Environment Protection Agency. Some features of this information are based on digital spatial data licenced from the Centre for Ecology and Hydrology, © NERC (CEH). This map is reproduced from Ordnance Survey material with the permission of Ordnance Survey on behalf of the Controller of Her Majesty's Stationery Office ©Crown Copyright. Any unauthorised reproduction infringes Crown copyright and may lead to prosecution or civil proceedings. SEPA lic. no. 100016991 (2018).

PVAs within LPD 8:

Tay

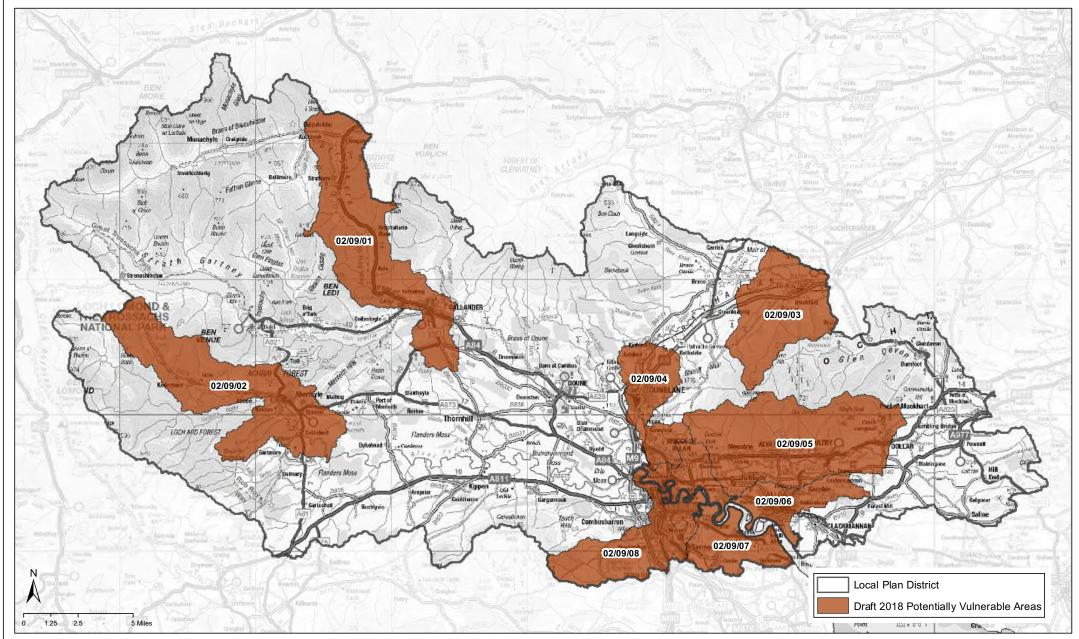




© 2018 Scottish Environment Protection Agency.
Some features of this information are based
on digital spatial data licenced from the Centre
for Ecology and Hydrology, © NERC (CEH). This map
is reproduced from Ordnance Survey material with the
permission of Ordnance Survey on behalf of the Controller
of Her Majesty's Stationery Office ©Crown Copyright.
Any unauthorised reproduction infringes Crown copyright
and may lead to prosecution or civil proceedings.
SEPA lic. no. 100016991 (2018).

PVAs in LPD 7:
Tay Estuary and Montrose Basin



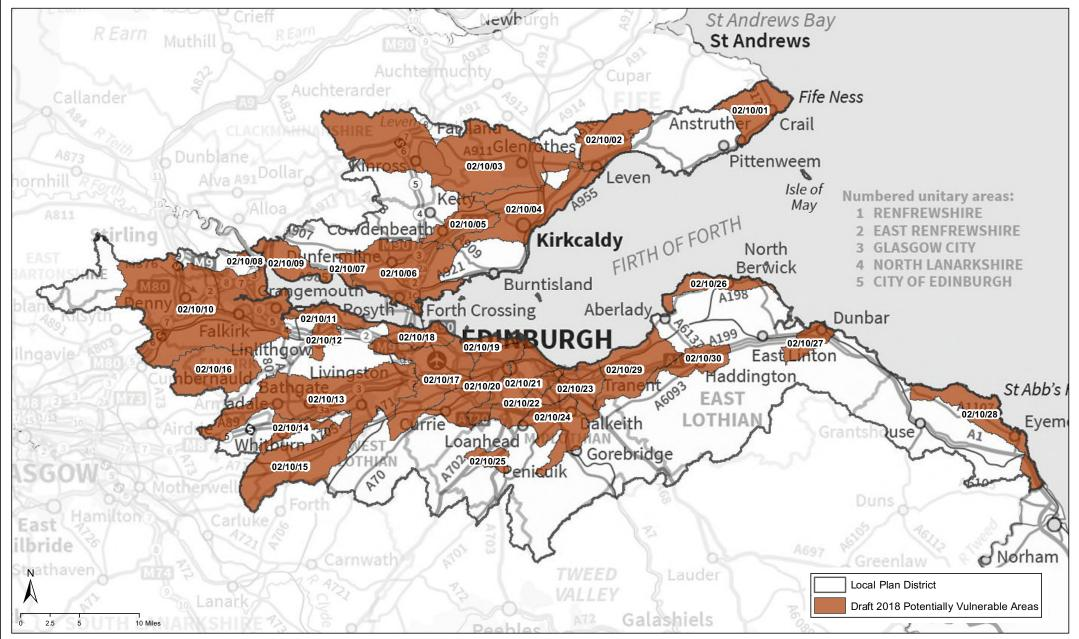


© 2018 Scottish Environment Protection Agency. Some features of this information are based on digital spatial data licenced from the Centre for Ecology and Hydrology, © NERC (CEH). This map is reproduced from Ordnance Survey material with the permission of Ordnance Survey on behalf of the Controller of Her Majesty's Stationery Office ©Crown Copyright. Any unauthorised reproduction infringes Crown copyright and may lead to prosecution or civil proceedings. SEPA lic. no. 100016991 (2018).

PVAs within LPD 9:

Forth





© 2018 Scottish Environment Protection Agency. Some features of this information are based on digital spatial data licenced from the Centre for Ecology and Hydrology, © NERC (CEH). This map is reproduced from Ordnance Survey material with the permission of Ordnance Survey on behalf of the Controller of Her Majesty's Stationery Office ©Crown Copy right. Any unauthorised reproduction infringes Crown copyright and may lead to prosecution or civil proceedings. SEPA lic. no. 100016991 (2018).

PVAs within LPD 10: Forth Estuary

