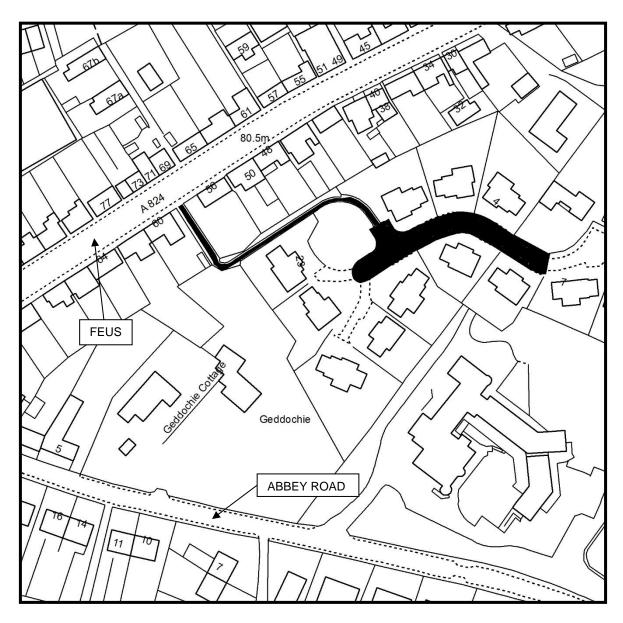
Schedule for Additions to the List of Public Roads

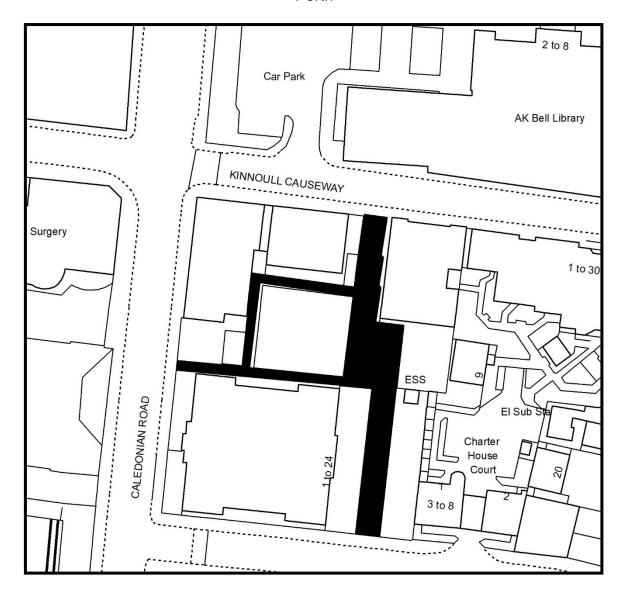
						Street		Financial Implications	
Town	Street Name	Construction Consent No.	Developer	Length	Ward	Lighting Columns	Remarks	Roads	Street Lighting
Auchterarder	St Serf's Place	CC/PK/15/07	Stephen Gardiner Homes	97m	7	5		£2,178	£325
Auchterarder	St Serf's Place by number 8 to number 60 Feus	CC/PK/15/07	Stephen Gardiner Homes	104m	7	5	Remote footpath	£389	£325
Perth	Andrew Heiton Court	CC/PK/15/03	Caledonian Housing Association	75m	12	4		£1,684	£260
Perth	Andrew Heiton Court remote footpaths leading to Caledonian Road and rear of 25 to 39	CC/PK/15/03	Caledonian Housing Association	74m	12	3	Remote footpaths	£277	£195
Perth	Ethel Moorhead Place	CC/PK/13/02	Bellway Homes Scotland	211m	12	10		£4,737	£650
Perth	Frances Gordon Road	CC/PK/13/02	Bellway Homes Scotland	397m	12	15		£8,913	£975
Perth	Scoonieburn Hill	CC/PK/13/02	Bellway Homes Scotland	27m	12	1		£606	£65
Perth	Nimmo Avenue	CC/PK/16/08 CC/PK/16/09	Perth & Kinross Council	0m	11	0	Widening of existing footway for new housing deveopments	£281	£0
Stormontfield	Colenhaugh	N/A	Frontagers	255m	2	0	Upgraded to an adoptable standard as part of the unadopted roads policy	£5,725	£0
TOTALS				1240m		43		£24,790	£2,795

St Serf's Place, St Serf's Place by number 8 to number 60 Feus, Auchterarder



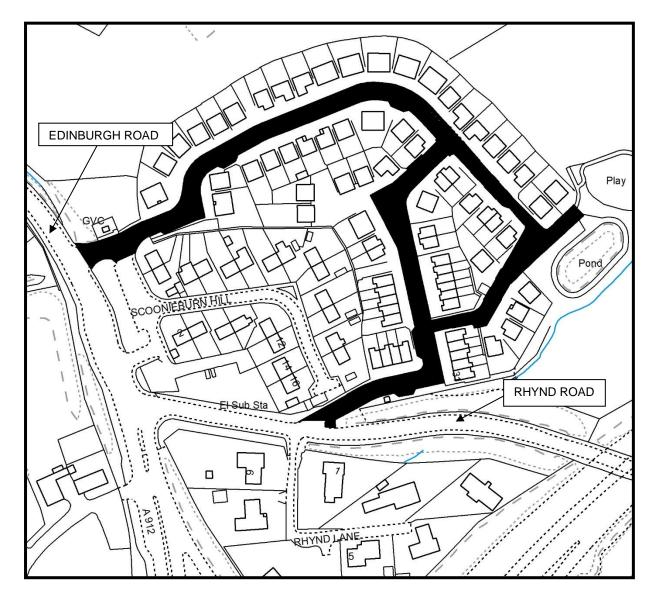
© Crown copyright [and database rights] 2020. OS 100016971. Use of this data is subject to terms and conditions.

Andrew Heiton Court, Andrew Heiton Court remote footpaths leading to Caledonian Road and rear of 25 to 39, Perth



© Crown copyright [and database rights] 2020. OS 100016971. Use of this data is subject to terms and conditions.

Ethel Moorhead Place, Frances Gordon Road, Scoonieburn Hill, Perth



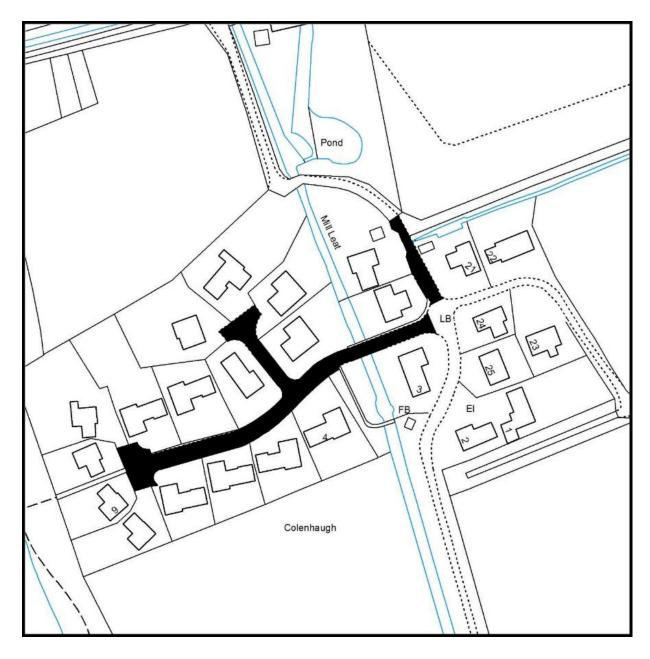
© Crown copyright [and database rights] 2020. OS 100016971. Use of this data is subject to terms and conditions.

Nimmo Avenue, Perth



 $\hfill \hfill \hfill$

Colenhaugh, Stormontfield



 $\hfill \hfill \hfill$